

MEETING OF THE LICENSING (MISCELLANEOUS) SUB-COMMITTEE A

TUESDAY 3RD AUGUST 2010 AT 6.00 P.M.

COMMITTEE ROOM, THE COUNCIL HOUSE, BURCOT LANE, BROMSGROVE

MEMBERS: Councillors Mrs. R. L. Dent (Chairman), J. T. Duddy,

Mrs. J. M. L. A. Griffiths, B. Lewis F.CMI, Ms. J. A. Marshall,

D. McGrath and Mrs. C. J. Spencer

AGENDA

<u>LICENSING (MISCELLANEOUS) SUB-COMMITTEE A HEARING PROCEDURE - STREET TRADING CONSENT APPLICATION (Pages 1 - 4)</u>

- 1. To receive apologies for absence and notification of substitutes
- 2. Declarations of Interest
- 3. Application for a Street Trading Consent Kirsty Humphrey, A442 Bromsgrove (Pages 5 20)
- 4. Application for a Street Trading Consent David Alcock, Bransons Cross, Broad Lane, Beoley (Pages 21 88)
- 5. To consider any other business, details of which have been notified to the Head of Legal, Equalities and Democratic Services prior to the commencement of the meeting and which the Chairman considers to be of so urgent a nature that it cannot wait until the next meeting
- 6. Exclusion of the Public

[Should it prove necessary, in the opinion of the Chief Executive, to exclude the public from the meeting at any point during the proceedings in relation to any item(s) of business on the grounds that either exempt and/or confidential information is likely to be divulged, the following resolution(s) will be moved:

"That under Section 100 I of the Local Government Act 1972, as amended, it/they involve the likely disclosure of <u>exempt</u> information as defined in Part I of Schedule 12A to the Act, as amended, the relevant paragraphs of that part being (...to be specified by the Chairman at the meeting), and that it is in the public interest to do so."; and/or

"That under Section 100 A of the Local Government Act 1972, as amended, it/they involve the likely disclosure of <u>confidential</u> information which would be in breach of an obligation of confidence."]

K DICKS
Chief Executive

The Council House Burcot Lane BROMSGROVE Worcestershire B60 1AA

27th July 2010

STREET TRADING CONSENT APPLICATION LICENSING (MISCELANOUS) SUB-COMMITTEE

HEARING PROCEDURE

- 1. The Chairman will open the hearing and introduce members of the Sub-Committee and officers present.
- 2. The Chairman will ask all other people present to introduce themselves.
- 3. The Chairman will inform those present that the meeting is being recorded.
- 4. The Chairman will remind the Applicant that he/she can be represented by a legal representative at his/her own expense.
- 5. The Licensing Manager will present the report.
- 6. The Chairman will invite Members of the Sub-Committee and all other parties present to put any relevant questions to the Licensing Manager.
- 7. The Chairman will invite the Applicant and/or his/her representative to present his/her case and call any witnesses. The Applicant will be allowed a maximum of 10 minutes to present the case.
- 8. The Chairman will invite Members of the Sub-Committee and all other parties present to put any relevant questions to the Applicant and/or his/her representative.
- 9. Consultees / Interested Parties will be invited to present their representations or elect a spokesperson (which may be a Councillor) to speak on their behalf. New representations must not be raised. A maximum of 10 minutes will be allowed for the Consultees / Interested Parties to present their case(s). If two or more Consultees / Interested Parties wish to address the Sub-Committee the 10 minutes will be divided between them.
- 10. The Chairman will invite Members of the Sub-Committee and all other parties present to put any relevant questions to the Consultees / Interested Parties.
- 11. The Consultees / Interested Parties will be invited to sum up. A maximum of 5 minutes will be allowed.
- 12. The Applicant will be invited to sum up. A maximum of 5 minutes will be allowed.

- 13. At the conclusion of the hearing all parties, including the Licensing Manager, will be asked to withdraw. The Members of the Sub-Committee, the Legal Adviser and the Committee Services Officer will remain.
- 14. Once the Sub-Committee has reached its decision, all parties will be invited to return. The Sub-Committee's decision, together with the reasons for the decision, will be announced by the Chairman.
- 15. The Sub-Committee's decision will be confirmed in writing to the Applicant and those parties who made representations.

There is no right of appeal against the Council's decision to refuse to grant or revoke a Street Trading Consent.

Please Note:

- 1) Each application coming before the Licensing Sub-Committee will be treated on its own merits. In determining an application for a Street Trading Consent, the Council will consider the following factors:
 - (a) **Public Safety** does the location of the proposed trading site represent or is it likely to represent, a substantial risk to the public and users of the highway? The Council will consider things like important sight lines for CCTV cameras, requirements of emergency vehicles, fire hazards, hygiene and the safety of access to or from the trading site.
 - (b) **Public Order** does the street trading activity represent, or is it likely to represent, a substantial risk to public order?
 - (c) The avoidance of public nuisance does the street trading activity represent, or is it likely to represent, a substantial risk of nuisance to the public from noise, smell, litter or late night disturbance?
 - (d) Needs of the area are there enough other trading outlets to serve the needs of the area? A Street Trading Consent will not be granted where it is considered that there are already enough traders trading in the vicinity (from shops or other stalls) in goods in which the applicant wishes to trade, or if there is an existing concentration of street traders in the street in which the applicant wishes to trade.
 - (e) **Consultation** relevant responses from consultees.
 - (f) Guidance issued under the Local Government Miscellaneous Provisions Act 1982
 - (g) Bromsgrove District Council's Street Trading Consent Policy
- 2. The Chairman may require any person who in his/her opinion is behaving in a disruptive manner to leave the meeting, and may refuse to permit that person to return, or permit him/her to return only on such conditions as the Chairman may specify. However, such person may, before the end of the hearing, submit in writing any information which he/she would have been entitled to have given orally at the meeting had he/she not been required to leave.
- 3. Decisions may be taken in the absence of the Applicant or any other party. All notices and representations received from absent parties will be considered.

- 4. Questioning must not be hostile or intended to unfairly undermine the position of any party.
- 5. Late evidence will only be considered with the agreement of all parties present.
- 6. In cases where a decision cannot be given at the end of the hearing, the decision will be made within 5 working days.
- 7. All meetings are recorded.

LICENSING SUB-COMMITTEE

3RD AUGUST 2010

STREET TRADING CONSENT - APPLICATION

Relevant Portfolio Holder	Cllr. P. Whittaker			
Relevant Head of Service	Head of Planning and Environment Services			
Key Decision / Non-Key Decision				

1. SUMMARY OF PROPOSALS

1.1 To consider an application to permit street trading in respect of Kirsty Humphrey who is a trader providing hot and cold food and drinks from a mobile unit sited at A441, Bromsgrove.

2. RECOMMENDATIONS

- 2.1 That Members determine the application. The application may be:
 - 2.1.1 granted in whole or in part (with additional conditions, if appropriate) and subject to Ms Humphrey producing a trade waste agreement as set out at 12.1 of the Street Trading Policy or,
 - 2.1.2 refused,

provided that the Sub-Committee's decision is consistent with the Council's Street Trading Consent Policy.

3. BACKGROUND

- 3.1 In accordance with the Street Trading Policy, a responsible authority is entitled to make representations. Responsible authorities include:-
 - the Highways Authority Worcestershire County Council;
 - the Chief Officer of Police;
 - the Council's Environmental Health team;
 - the Council's Street Scene and Community Services team;
 - the Council's Economic Development team;
 - Trading Standards;
 - the Parish Council (if any) in which the Trading Unit is to be located;.
 - the Ward Councillors

LICENSING SUB-COMMITTEE

3RD AUGUST 2010

- 3.2 In accordance with the Street Trading Policy, the owners/occupiers of any properties near to the proposed location of the trading site for which an application has been made are entitled to make representations. "Near to" is not defined in the Street Trading Consent Policy.
- 3.3 There are no residents / business premises near to the proposed site.

4. KEY ISSUES

- 4.1 The Licensing Authority received an application on 6th may 2010 to conduct Street Trading, in accordance with the Street Trading Policy at A441, Bromsgrove Please see Appendix A
- 4.2 The application is seeking the following permissions:

Street Trading

07.00 am – 18:00pm Monday to Sunday;

Actual opening hours

- 07:00am 18:00pm Monday to Sunday;
- 4.3 A representation has been received from one of the responsible authorities namely Councillor R. Hollingworth. Please see Appendix B
- 4.4 A plan indicating the location of the proposed street trading site is attached at Appendix C.
- 4.5 A photograph of the Snack Van can be found at Appendix D.
- 4.6 Ms. Humphrey has been invited to the meeting to put forward her case.
- 4.7 All those making objections to this application have been invited to the meeting so they can put forward their case.

5. FINANCIAL IMPLICATIONS

5.1 Paragraph 6.4 of the Street Trading Consent Policy states if an application for a Street Trading Consent is refused the Council will refund the fee in full.

LICENSING SUB-COMMITTEE

3RD AUGUST 2010

6. **LEGAL IMPLICATIONS**

- 6.1 The Local Government Miscellaneous Provisions Act 1982 section 3 empowers local authorities to designate all or part of their areas for the purposes of street trading. Schedule 4 of that Act specifies the procedure for resolving to designate streets, and for issuing Street Trading Consents.
- 6.2 Paragraph 7 of Schedule 4 of the Act permits the Council to grant a Street Trading Consent if they think fit and to attach conditions to it as they consider reasonable necessary to prevent obstruction of the street or danger to persons using it; or nuisance or annoyance (whether to persons using the street or otherwise). Model Conditions are included within the Bromsgrove District Council, Street Trading Policy.
- 6.3 Paragraph 8 of Schedule 4 of the Act, further permits the Council to include in a Street Trading Consent permission for its holder to trade in a Consent Street from a stationary van, cart, barrow or other vehicle or from a portable stall.
- 6.4 Paragraph 10 of Schedule 4 of the Act states that a Street Trading Consent may be granted for any period not exceeding 12 months, but may be revoked at any time.
- 6.5 There is no right of appeal against the refusal to grant a Street Trading Consent.
- 6.6 The Sub-Committee must have regard to the Street Trading Consent Policy adopted by Bromsgrove District Council on 20th January 2010.
- 6.7 The Sub-Committee is reminded that the Human Rights Act 1998 guarantees the right to a fair hearing for all parties in the determination of their civil rights.

7. POLICY IMPLICATIONS

7.1 The Sub-Committee must have regard to the Street Trading Consent Policy adopted by Bromsgrove District Council on 20th January 2010.

8. COUNCIL OBJECTIVES

8.1 CO1 – Regeneration, Priority Economic Development

LICENSING SUB-COMMITTEE

3RD AUGUST 2010

9. RISK MANAGEMENT INCLUDING HEALTH & SAFETY CONSIDERATIONS

- 9.1 The main risk associated with the details included in this report are:
 - Decision made without having regard to Council Policy.
- 9.2 This risk is being managed as follows:
 - Adhere to all licensing policies and legislation when determining applications for all licensing functions.
 - Risk Register: Planning and Environment Services
 - Key Objective Ref No. 8

10. CUSTOMER IMPLICATIONS

10.1 All parties will be notified of the Council's decision in writing.

11. EQUALITIES AND DIVERSITY IMPLICATIONS

11.1 All applicants are dealt with on their own individual merits are accepted in line with legislation and Council Policy.

12. <u>VALUE FOR MONEY IMPLICATIONS, PROCUREMENT AND ASSET MANAGEMENT</u>

- 12.1 None.
- 13. CLIMATE CHANGE, CARBON IMPLICATIONS AND BIODIVERSITY
- 13.1 None.
- 14. HUMAN RESOURCES IMPLICATIONS
- 14.1 None
- 15. GOVERNANCE/PERFORMANCE MANAGEMENT IMPLICATIONS
- 15.1 None

LICENSING SUB-COMMITTEE

3RD AUGUST 2010

16. <u>COMMUNITY SAFETY IMPLICATIONS INCLUDING SECTION 17 OF</u> <u>CRIME AND DISORDER ACT 1998</u>

16.1 None

17. HEALTH INEQUALITIES IMPLICATIONS

17.1 None

18. **LESSONS LEARNT**

18.1 None

19. COMMUNITY AND STAKEHOLDER ENGAGEMENT

19.1 None

20. OTHERS CONSULTED ON THE REPORT

Portfolio Holder	Yes
Chief Executive	No
Executive Director (S151 Officer)	No
Executive Director – Leisure, Cultural, Environmental and Community Services	No
Executive Director – Planning & Regeneration, Regulatory and Housing Services	No
Director of Policy, Performance and Partnerships	No
Head of Service	Yes
Head of Resources	No
Head of Legal, Equalities & Democratic Services	No
Corporate Procurement Team	No

LICENSING SUB-COMMITTEE

3RD AUGUST 2010

21. WARDS AFFECTED

This report affects the Ward of Furlongs

22. APPENDICES

Appendix A – Application

Appendix B – Letter of Representation from responsible authority

Appendix C - Location plan of the proposed site

Appendix D - Photograph of the Snack Van

23. BACKGROUND PAPERS

Street Trading Policy

AUTHOR OF REPORT

Name: Sue Garratt – Licensing Manager E Mail: <u>sue.garratt@redditchbc.gov.uk</u> or

s.garratt@bromsgrove.gov.uk

Tel: (01527) 534100

Bromsgrove District Council 6.05.10 5552.00

Application for a Street Trading Consent


Full Name			
Kirsby Hu	mphrey		
Full Residential Ac	ldress		
Telephone No.		Email	
National Insurance	e No.		
I hereby apply for in the street as a n		L of a Street Trading	g Consent to sell goods
Hours/Days of Ope		Cridov	3 (am
Monday Tuesday	70m - 6pm 7am - 6pm	Friday Saturday	7am - 60m
Wednesday	70m - 6pm	Sunday	7am - 6pm 7am - 6pm 7am - 6pm
Thursday	7am-6pm		
To sell (describe a	rticles to be sold)		
Burgers, he	ok clays ex	ion + bread	
	ichthy opb	on + break	icfusts
Drinks			
Proposed trading I	ocation (please also	attach map showin	n exact location)
A441 B	omerone, e	England, Un	ited kinsdom
	3	30.0	
The mobile unit is	kept at the following	address when not t	trading

Description of mobile unit, including dimensions	
H - 222cm, W- 204.5cm, L-	311.5cm
front opening houch and do	or on back
If you are selling food or beverages, please state, if ar are registered with.	ny, which local authority yo
Bromsyrue	
I understand that any vehicle will be inspected prior to	the start of trading.
I enclose the following items with this application:	
A colour photograph of the mobile Unit/vehicle	
A recent passport sized photograph of the	
applicant	
Food Hygiene Training Certificates (if relevant)	
Certificate of inspection for any fire extinguishers	
Certificate to show electrical/gas installations have been tested and are safe	
Public liability insurance to 5 Million pounds	~
Plan showing proposed location of unit when	
trading	
trading Evidence of Trade Waste Agreement	
Evidence of Trade Waste Agreement	
Evidence of Trade Waste Agreement Annual Consent Fee - £552 – cheques made	
Annual Consent Fee - £552 – cheques made payable to Bromsgrove District Council	
Evidence of Trade Waste Agreement Annual Consent Fee - £552 – cheques made	
Annual Consent Fee - £552 – cheques made payable to Bromsgrove District Council Occasional Consent Fee £25 per day - cheques made payable to Bromsgrove District Council	
Evidence of Trade Waste Agreement Annual Consent Fee - £552 – cheques made payable to Bromsgrove District Council Occasional Consent Fee £25 per day - cheques	

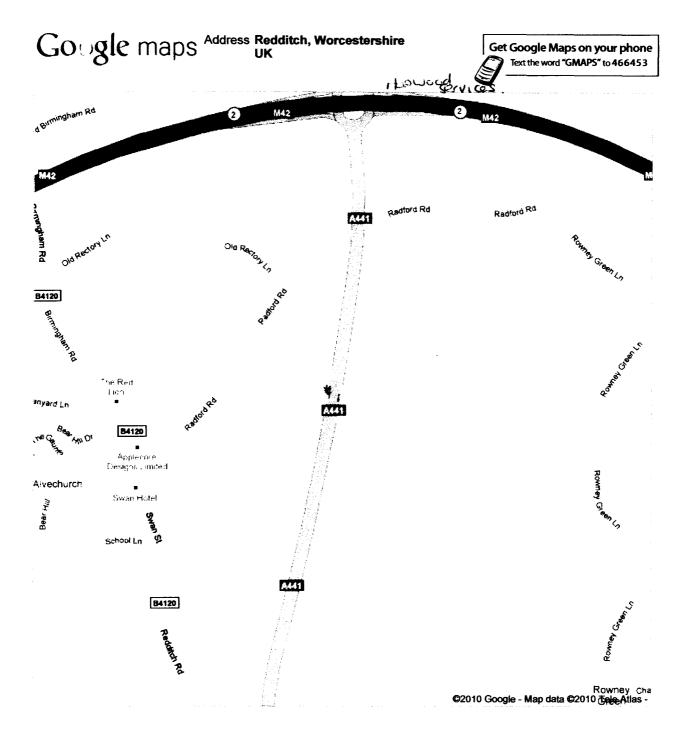
Please return this form and any supporting documents to the Licensing Section, Planning and Environment, Bromsgrove District Council, The Council House, Burcot Lane, Bromsgrove, Worcs., B60 1AA

05/05/2010

Telephone: 01527 881626 Email: licensing@bromsgrove.gov.uk



Page 13



* - location of planned site



Sent: 03 June 2010 09:45

<u>.</u>

Cc:

Subject: FW: application for a licence for hot food van on A441 near Hopwood

Importance: High

From: Roger Hollingworth Sent: 03 June 2010 08:40

To: Pauline Ross

Subject: application for a licence for hot food van on A441 near Hopwood

Pauline

Would you please forward this objection to the appropriate person

I wish to object strongly to the application for a street trader's licence on the A441 at Hopwood

This stall encourages heavy goods vehicles to park on the side of a very fast busy road

pass on foot, with a push chair or with a wheelchair. These vehicles damage the verges and vehicles and frequently block the footpath making it impossible to

They also make no attempt to clear the rubbish left by their customers, which costs the council tax payers for the council to keep removing the litter caused by this hot food van being where it is.

Just across the road is a proper lorry park, with planning permission and on which business rates are paid

first impression of the district. This road is a gateway to Bromsgrove, which frequently looks like a land fill site, and does not present a good

Roger Hollingworth

Any A11 Statements email and and any opinions expressed are District Council email: files transmitted with those it t are intended of the author solely for the use of and do not necessarily solely of

This page is intentionally left blank

Goeske maps Address Redditch, Worcestershire





* - location of planned site

This page is intentionally left blank



This page is intentionally left blank

LICENSING

SUB-COMMITTEE

3rd August 2010

STREET TRADING CONSENT - APPLICATION

Relevant Portfolio Holder	Cllr. P. Whittaker
Relevant Head of Service	Steve Jordan - Head of Worcestershire Regulatory Services
Key Decision / Non-Key Decision	

1. SUMMARY OF PROPOSALS

1.1 To consider an application to permit street trading in respect of David Alcock who is a trader providing hot and cold food and drinks from a mobile unit sited at Bransons Cross, Broad Lane, Beoley.

2. RECOMMENDATIONS

- 2.1 That Members determine the application. The application may be:
 - 2.1.1 granted in whole or in part (with additional conditions, if appropriate) and subject to Mr. Alcock producing a trade waste agreement as set out at 12.1 of the Street Trading Policy and Public Liability insurance to 5 million pounds;

or,

2.1.2 refused,

provided that the Sub-Committee's decision is consistent with the Council's Street Trading Consent Policy.

3. BACKGROUND

- 3.1 In accordance with the Street Trading Policy, a responsible authority is entitled to make representations. Responsible authorities include:-
 - the Highways Authority Worcestershire County Council;
 - the Chief Officer of Police;
 - the Council's Environmental Health team;
 - the Council's Street Scene and Community Services team;
 - the Council's Economic Development team;
 - Trading Standards;
 - the Parish Council (if any) in which the Trading Unit is to be located:.
 - the Ward Councillors

LICENSING

SUB-COMMITTEE

3rd August 2010

3.2 In accordance with the Street Trading Policy, the owners/occupiers of any properties near to the proposed location of the trading site for which an application has been made are entitled to make representations. "Near to" is not defined in the Street Trading Consent Policy.

4. KEY ISSUES

- 4.1 The Licensing Authority has received an application to conduct Street Trading, in accordance with the Street Trading Policy at Broad Lane, Branson's Cross. Please see appendix A.
- 4.2 The application is seeking the following permissions:

Street Trading

07:00 am – 15:00pm Monday to Saturday,

Actual opening hours

- 07.00 am 15:00pm Monday to Saturday;
- 4.3 No representations have been received from the responsible authorities named at 3.1 above.
- 4.4 Properties near to the proposed site as specified in 3.2 and 4.1 above have been notified and letters of objection have been received. Please see Appendix B
- 4.5 A plan indicating the location of the proposed street trading site is attached at Appendix C.
- 4.6 A photograph of the Snack Van can be found at Appendix D.
- 4.7 Mr. Alcock has been invited to the meeting to put forward his case.
- 4.8 All those making objections to this application have been invited to the meeting so they can put forward their case.

5. FINANCIAL IMPLICATIONS

5.1 Paragraph 6.4 of the Street Trading Consent Policy states if an application for a Street Trading Consent is refused the Council will refund the fee in full.

LICENSING

SUB-COMMITTEE

3rd August 2010

6. LEGAL IMPLICATIONS

- 6.1 The Local Government Miscellaneous Provisions Act 1982 section 3 empowers local authorities to designate all or part of their areas for the purposes of street trading. Schedule 4 of that Act specifies the procedure for resolving to designate streets, and for issuing Street Trading Consents.
- 6.2 Paragraph 7 of Schedule 4 of the Act permits the Council to grant a Street Trading Consent if they think fit and to attach conditions to it as they consider reasonable necessary to prevent obstruction of the street or danger to persons using it; or nuisance or annoyance (whether to persons using the street or otherwise). Model Conditions are included within the Bromsgrove District Council, Street Trading Policy
- 6.3 Paragraph 8 of Schedule 4 of the Act, further permits the Council to include in a Street Trading Consent permission for its holder to trade in a Consent Street from a stationary van, cart, barrow or other vehicle or from a portable stall.
- 6.4 Paragraph 10 of Schedule 4 of the Act states that a Street Trading Consent may be granted for any period not exceeding 12 months, but may be revoked at any time.
- 6.5 There is no right of appeal against the refusal to grant a Street Trading Consent.
- 6.6 The Sub-Committee is reminded that the Human Rights Act 1998 guarantees the right to a fair hearing for all parties in the determination of their civil rights.

7. POLICY IMPLICATIONS

7.1 The Sub-Committee must have regard to the Street Trading Consent Policy adopted by Bromsgrove District Council on 20th January 2010

8. COUNCIL OBJECTIVES

8.1 CO1 – Regeneration, Priority Economic Development

LICENSING

SUB-COMMITTEE

3rd August 2010

9. RISK MANAGEMENT INCLUDING HEALTH & SAFETY CONSIDERATIONS

- 9.1 The main risk associated with the details included in this report are:
 - Decision made without having regard to Council Policy.
- 9.2 This risk is being managed as follows:
 - Adhere to all licensing policies and legislation when determining applications for all licensing functions.
 - Risk Register: Planning and Environment Services
 - Key Objective Ref No. 8

10. CUSTOMER IMPLICATIONS

10.1 All parties will be notified of the Council's decision in writing.

11. EQUALITIES AND DIVERSITY IMPLICATIONS

11.1 All applicants are dealt with on their own individual merits and are accepted in line with legislation and Council Policy.

12. <u>VALUE FOR MONEY IMPLICATIONS, PROCUREMENT AND ASSET MANAGEMENT</u>

- 12.1 None.
- 13. CLIMATE CHANGE, CARBON IMPLICATIONS AND BIODIVERSITY
- 13.1 None.
- 14. HUMAN RESOURCES IMPLICATIONS
- 14.1 None
- 15. GOVERNANCE/PERFORMANCE MANAGEMENT IMPLICATIONS
- 15.1 None

LICENSING

SUB-COMMITTEE

3rd August 2010

16. <u>COMMUNITY SAFETY IMPLICATIONS INCLUDING SECTION 17 OF</u> <u>CRIME AND DISORDER ACT 1998</u>

16.1 None

17. HEALTH INEQUALITIES IMPLICATIONS

17.1 None

18. **LESSONS LEARNT**

18.1 None

19. COMMUNITY AND STAKEHOLDER ENGAGEMENT

19.1 Please see paragraphs 3.1 and 3.2 above.

20. OTHERS CONSULTED ON THE REPORT

Portfolio Holder	Yes
Chief Executive	No
Executive Director (S151 Officer)	No
Executive Director – Leisure, Cultural, Environmental and Community Services	No
Executive Director – Planning & Regeneration, Regulatory and Housing Services	Yes
Director of Policy, Performance and Partnerships	No
Head of Service	Yes
Head of Resources	No
Head of Legal, Equalities & Democratic Services	No
Corporate Procurement Team	No

LICENSING

SUB-COMMITTEE

3rd August 2010

21. WARDS AFFECTED

This report affects the Ward of Slideslow.

22. APPENDICES

Appendix A – Application

Appendix B – Letters of objections from local residents

Appendix C - Small map of location Appendix D - Photograph of Mobile Van

23. BACKGROUND PAPERS

Street Trading Consent Policy

AUTHOR OF REPORT

Name: Sue Garratt – Licensing Manager E Mail: sue.garratt@redditchbc.gov.uk or

s.garratt@bromsgrove.gov.uk

Tel: (01527) 534100



Application for a Street Trading Consent

Description of mobile unit, including dimensions	The mobile unit is kept at the following address when not trading \(\subseteq \subse	Secret liading location (piease also attach map showing exact location)	Proposed trading location (places also attack man about the state of t	Thursday To sell (describe articles to be sold) Saturday Saturday Sunday น่อนะ	apply for GRANT / RENEWAL of a Street Treet as a mobile trader ays of Operation Friday > -	National Insurance No.	Telephone No. Email	Full Residential Address	Full Name OAVID ALCOCK
--	--	---	--	--	---	------------------------	---------------------	--------------------------	-------------------------

If you are selling food or beverages, please state, if any, which local authority you I enclose the following items with this application: I understand that any vehicle will be inspected prior to the start of trading are registered with. applicant trading Plan showing proposed location of unit when Public liability insurance to 5 Million pounds been tested and are safe Certificate to show electrical/gas installations have Food Hygiene Training Certificates (if relevant) A recent passport sized photograph of the A colour photograph of the mobile unit/vehicle Date made payable to Bromsgrove District Council Occasional Consent Fee £25 per day - cheques payable to Bromsgrove District Council Annual Consent Fee - £552 - cheques made Certificate of inspection for any fire extinguishers

Please return this form and any supporting documents to the Licensing Section, Planning and Environment, Bromsgrove District Council, The Council House, Burcot Lane, Bromsgrove, Worcs., B60 1AA

Telephone: 01527 881626 Email: licensing@bromsgrove.gov.uk



Salitarill Arden

04-06-2010.

Door Mr Downies

application to A Street Trading Bramsgrand District Consort Cource!

accordance location o Public Sul 1011123 I would like to object to this with represent to the chare application m Jos Toes 5 Sucresions the SNOW VON at risk section 4.1(a) pres say hous cons Dom the home and 3.

encironment problems. 000008 10v 150 11+ weekends hadge thes eft Ation do which Portaloo 07 Side docidod how the of طري osido itial Cal 0 7050 ito or ori consolation to the problems with boot also ED coaple 0100 DE CORT The st +35 read الع مع أوا 90 which Moud Fuss 5000 Rugo

Blocked Bruir a mantal Access to Sind kare Brook hoalth issues

This page is intentionally left blank



1st June, 2010

Dear Sir/Madam,

Objection to Street Trading in Broad Lane, Branson's Cross

HGVs, and abandoned trailers, sometimes overnight, they choose to leap the barriers. forced to use the underpass to cross the A435. Not so the drivers, who leave their cars result of fatal accidents the footpath crossing facility was denied locals who are now furniture and lighting often demolished on the sharp bend approach off the A435. As a pavement. Your records may show innumerable accidents over the years, with street business with passing drivers, who can only park on the road and quite often on the granting of consent. The site in question is totally on the road and pavement, only doing I wish to make representations re the current above application and strongly object to any

This is detrimental to the area and contributes to the general littering and mess. There is left on site a mobile fibre glass toilet which is a nuisance and probably smelly

Seafield Lane where they have canteen facilities, toilets and parking off the road. 24hrs a day, and a public house. Most of the HGV drivers go on to OAKLANDS in The service is not needed in the area which is well served by the shop across the road,

give Bromsgrove jurisdiction over Warwickshire planning matters. Please explain at your Boundaries) order 1993 wef Dec 1993 and 1.4.1994. What has happened since then to presumably over the handing over of planning responsibility, for this exact location, to and covered with soil to hide it. The grounds for the abrogation of responsibility were nothing to do with you. The waste remains having been bulldozered into huge mounds small triangular field immediately adjacent to this caravan and toilet, I was told it was Warwickshire County Council under Statutory Instrument 1993 No. 272 over the (County large lorryloads of mixed builders and apparent chemical waste being dumped on the I would like to know why in 1998, when I contacted Bromsgrove Council to tell them of

Yours Sincerely



Tanworth Solihull In Arden

30-05-2010

an eyesore we in Tanworth

re-licence to the street traderin the slip road (not a Lay- bye) off the A435 to Broad Lane.i am one of the residents that has encounted a very near miss as i exited the A435 i was met by a very large truck that was waiting for another one to move so he could take up this space this i feel is just an accident waiting to happen as there is just not enough space to allow queing for this sevice.ALso the siting of a Porto Loo is an eyesore we in Tanwor in the trees along the A435 advertising the snack bar two in the same tree.five in all. I have been observing this trader for more than a year now snack bar two in the for more than a year

both in winter and summer, have you noticed the distruction to the verges caused by these heavy goods vehicles and have now started to park and sleep over night.Please can we ask you to take some action on our behalf.

Yours sincerely

DEVELOPMENT CONTROL -3 JUN 2010

Tanworth in Arden Warwickshire

30 May 2010

7 JUN 2010

Bromsgrove District Council
Burcot Lane
Worcs B60 1AA

Dear Sirs

Application for a Street Trading Consent: Broad Lane, Branson's Cross

did not receive any such notice properties near the proposed location. Even though my house is under half a mile from the location I strangely I have seen an undated circular circulated to "The Occupier" which apparently is owners/occupiers of any

My thoughts on the matter are that the application should be refused on the following grounds :-

as such is not even a lay by. This part of the road is one way up to a point and I can foresee potential traffic problems from both directions. The location and use is not suitable; the area concerned is merely an access road from the A435 and

dangerous for vehicles to turn 180 degrees in this area as they cannot proceed past a certain point. use this stretch of road to park articulated and other vehicles. Apart from a potential shortage of space from vehicles leaving the A435 in a southerly direction to reach the site; others will use the two way section of the road to reach the site. This two way part is only meant for access to services and farm land and it would be If the use is formalised the use of signage and an established use will encourage more commercial vehicles to

for a permanent solution. One of these is the Alderhanger lay by which was closed a couple of years ago because of unseemly night time activity. This has deprived the A435 of a much needed lay by even if it has solved the evening problem. If the trees were cut or thinned it would expose the area and it could be re-opened and monitored If there is a need for a snack bar and toilet then the long standing problem of nearby areas should be resolved

accident waiting to happen. The sight line for people leaving the garage is the most appalling one I have experienced in over 40 years of driving. If a facility is needed for motorists then this whole areas should be redeveloped for fast food/snacks including an area for commercial vehicles. Secondly, the Branson's Cross junction with the garage on one side and the Cross and Bowling Green is an

the tone of the road which is the beginning of a well kept residential area. The snack bar on the A435 slip road to Broad Lane makes the area seem very scruffy and not in keeping with

means that the Council can turn them off the site at any time and this is an important aspect which would not be Finally, I do not agree to legalise the use of temporary building on a permanent basis. an option if the licence is granted If it is not legalised it

Yours faithfully,





3 June 2010

Bromsgrove District Council Burcot Lane Worcestershire B60 1AA



Dear Sir / Madam

Bransons Cross Street Trading Consent - David Alcock trading as Ants Snacks, Broad Lane,

person trading on the slip road leading from the A435 to Wood End We strongly oppose the granting of a street trading license for the above-named

your 'Criteria for Street Trading Consents'. The food van trading in this location breaches several of the clauses in 4.1 and 4.2 of

4.1

(a) Public Safety

the pedestrian walkway and creates a health & safety hazard for pedestrians We have witnessed on several occasions a build up of traffic around the van when to handle the size of vehicles and in addition, there is no space for these vehicles to park legally, therefore, they attempt to park on the pathway/road which results in damage to potential customers are trying to find somewhere to park. The area is not large enough

time before this happens if this is allowed to continue. are surprised there has not already been an accident, however, it is only a matter of by parking vehicles in the middle of the road cause a very real hazard for motorists. Traffic coming off the A435 onto the slip road is still travelling at speed and manoeuvres

(c) Public Order

whereby residents have to collect the debris left behind to keep their own properties cups which get blown from the area across the fields and is a serious hazard for the grazing animals in the adjoining fields. The litter can also be found in residential areas to the van on keeping the area tidy. clean and tidy. There seems little consideration given by either the owner or customers There is considerable litter left after the van has finished trading, particularly polystyrene

(d) Needs of the Area

by the residents of a hot food van parked on a slip road. This is a quiet residential area with no offices or work places nearby. There is no need

food van and the portable toilet. be little reason, if any, for lorries to access that area other than the location of the hot increases the number of large vehicles and traffic movement in the area. vehicles illegally parking overnight, which is unsightly for residents and considerable Since this van has been allowed to operate we have seen an increase in the number of There would

right to enjoy the views as you enter the village and our homes has been compromised caused much distress. We can see no benefit whatsoever to residents and feel our and to be met with the disruption and disturbance of this van as we enter the village has by this trader. A435. This is a very expensive residential area where residents have paid large sums for their houses. We keep our properties and gardens maintained to a high standard particularly as this is the first sight many people see on entering the village from the The van and the portable toilet, which is left there overnight, are very unsightly, We keep our properties and gardens maintained to a high standard

overnight parking of HGV's exacerbating an existing issue of inappropriate sexual snack van. This also encouraged visitors from outside of the area and resulted in action was taken in relation to the lay by located off the A435 which used to have a We would also like to draw your attention to the issues that we had to endure before

the residents and closed this area off. It is worth noting that the council did take onboard the comments and communication of

We very much trust the Council does not grant a license to this trader to trade at this temporary operation causes. lorries and vans can stop without the distress and disruption to residents that this We are sure there must be better locations that are fit for purpose where

PLANNING & ENVIRONMENT SERVICES


200

lanworth in Arden

Dear Sirs, wish to loage an objection

given the 24 hour garage directly apposite with a substantial chance of food of by David Alcock at Broad have Bransons Brad have & casestan consed by Cross. I see no road for this facility luter blowing from the area esto beverages. Adamsonally there is often cones. the application for a street tradung license

we fouthern



Re: Street Trading Application by David Alcock, at Bransons Cross

Dear Sirs,

public safety, public order and public nuisance issues as stated below: We wish to make representation concerning this application which we believe poses serious

- The siting of the mobile snack van is a risk to public safety. It is situated on a slip road moving road. using this snack van have to exit the A435 and then return onto it via Broad Lane, enough as the vehicles have to park on the verge, causing damage to it. Vehicles HGVs attempting to parallel park along the slip road. This slip road is clearly not wide road and even facing the wrong way and having to turn round. We have also seen occasions we have witnessed dangerous parking and vehicles reversing down the slip place for the vehicle manoeuvring that goes on there at busy periods. On numerous accommodate the HGVs and other vehicles that use it and is certainly not a good road is not a lay-by, nor is it a car park. The slip road is not wide enough to off the A435. It is not actually on Broad Lane as stated on the application. This slip increasing the traffic flow, particularly of slow moving HGVs crossing a busy fast
- 2. Increased HGV usage has led to increased noise levels for local residents and particularly us as we are so close.
- regulations. application as he has shown his blatant willingness to flaunt authority, rules and so and we also understand that he has been requested to remove these signs and he off the A435 and park on this slip road. It is our understanding that it is illegal to do The applicant has put up signage along the A435 actively encouraging HGVs to pull has failed to do so. This is a good enough reason in its own right to refuse his
- The applicant has placed a portaloo on the site. On several occasions we have seen the slip road. This has only happened since the snack van appeared once the snack van has left for the day. This encourages HGVs to park overnight on and we suspect may contravene environmental standards. It is also left overnight this on its side and it is currently leaning at an angle that must make it difficult to use

- UT. The overall site is unsightly and not complementary to the character of the area, to park on. In wet weather mud from the verges is often transferred onto the road verges have not been repaired but they need to be. They are not intended for HGVs road through increased traffic was so bad that it had to be resurfaced recently. The A435 (which we assume is illegal). The portaloo is unsightly. The damage to the slip with flags flying from the van, badly written signage close to the site and along the which is unsightly and could prove dangerous.
- 6 This trader is not bringing anything new to the area. There are numerous snack vans services. This applicant has to advertise because he is taking traffic off the dual carriageway, effectively in to a residential area. along the A435 with better and safer access. These other vans do not advertise their

ignoring highways regulations by putting up cheap signage on the highway. He has built up a wrong messages to law abiding citizens. clientele through these actions and if his application was to be successful it sends out all the What we find most galling about this applicant is that he has been allowed to prosper by

allowing vehicles to exit the A435 in a safe manner, and to repair the verges. We strongly urge you to refuse this application, return this slip road to its proper purpose of



Warwickshire Solihull Tanworth-in-Arden

Bromsgrove District Council Planning and Environmental Services Mr John Davies

Burcot Lane The Council House

Bromsgrove

B60 1AA



Dear Mr Davies

STREET TRADING APPLICATION

I object to the street trading licence application reference to a mobile roadside snack bar apparently known as Ants Snacks situated on Broad Lane, Branson's Cross on the slip road just off A435.

I live very close to where this mobile vehicle parks and the portable toilet that is now left there overnight. In addition, the presence of the facility encourages HGVs and others to this street trading, which is completely uncharacteristic of this residential area, could be allowed to continue: park overnight in a wholly unsuitable and dangerous place. I am appalled by the fact that

Specifically, the grounds for my objection are:

Road safety

- There are several unsightly signs on the main trunk road A435 travelling South and this could lead to distraction and accident as HGVs and others seek the exit.
- 0 vehicles exit from A435 (a fast road) onto the slip road where there is no proper warning of the snack place and the line of parked vehicles. Some of these vehicles The parking of several vehicles on the slip road could lead to real danger as are left overnight.
- C Emergency vehicles leaving A435 South or turning there to take the A435 North could be impeded by the parked vehicles

Cont'd/....

Mr John Davies Page 2

2. Safety - public health and hygiene

a portable toilet. We cannot see how appropriate food hygiene can be maintained at a roadside site with

3. Need for the trading

- മ travelled only six miles from the Birmingham City boundary where there are many facilities. Many long distance travellers will have come from M42 just a mile away North on A435. For those who have travelled East on M42, they will have just passed a service area as they come to the A435 junction. Those who were reasonable proximity. travelling West on M42 will have found service centres on M40 and M42 within There is absolutely no need for this facility. Travellers on A435 South will have
- 0 snacks, chocolate bars and similar as well as petrol and a full range of convenience There is a garage at Branson's Cross (just across the road from the site that is the subject of the application). The garage has a toilet and sells sandwiches and store type items.

4. Damaging the character of the area

presence of this street trading outlet at this location is completely out of character for It is completely inappropriate to have vehicles parked overnight at this site. The the series of signs painted on to rough sign boards and fastened to trees along A435. The temporary toilet and the snack bar itself are ugly and damaging to the area as are

street trading licence Please take this letter as a statement of wholehearted objection to the application for a

Yours sincerely



Tanworth In Arden Warwickshire

8 June, 2010


Lane, Branson's Cross Ref: - Street Trading Consent Bromsgrove District Council - Ants Snacks, Broad

Dear Sir,

following reasons. the site in question, wish to formally raise objection to the application for the I refer to your recent undated letter regarding the above and living very close to

- We believe that there is a fundamental health and safety issue here in that we causing traffic to back up. These are accidents waiting to happen. back into position adjacent to the loo again blocking the slip road and over by the local children, this has to be emptied by a vehicle, which has to matter of his portaloo, which is not only unsightly and prone to being tipped themselves into a parking place in the very restricted area. Finally there is the particular matter, I personally have been involved in the problem of cars way they came in, causing vehicles to back up along the slip road. On this do a three point turn on this very narrow strip of road, in order to go out the snack tried to access the A435 the wrong way down the slip road into the already know of one incident when a non resident was drawn off Broad Lane backing up along the slip road while two or three HGV's try to manoeuvre vehicles, which had entered the slip road from Broad Lane and then trying to oncoming traffic. In addition we have witnessed vans and similar sized by his advertising boards into the slip road and then when he had finished his
- 2 taxes) paid the costs associated with those repairs and not the root cause of doubt the Council or the Highways authority (and indirectly us through our activity commenced and which is already starting to deteriorate again. No edgings and the road surface, which has had to be repaired since this latest constructed with the by-pass in the 1970's. It has never been a lay by advertising "Snax" in the lay by ahead. May I point out that this is not a lay the damage – the street trader. Further more these heavy lorries have already broken up both the kerb by but a slip road leading from the A435 into Broad Lane, which was The current trader has unsightly boards in trees along the side of the A435,
- S We understand that there are regulations governing the size and positioning his ugly signs to trees etc., we are advised that he has protected these signs of signage along our roads. Not only has this man trespassed in order to fix by installing trip wires and

- 4 There is also the question of litter building up both in the verge and in the again affecting our semi rural lives. bags being tossed into the field. The farmer used to keep animals in this field field behind the slip road. This can be considerable at times with whole black usually horses and sheep but since this trading commenced this has stopped
- 5 during 2005 through to 2007, against which the local people worked so hard We now also have a situation where HGV's are now using the slip road to to remove it. which went on just down this same section of road in Alderhanger Lane, which could also be a fuse for the re-appearance of the unsociable activities park up over night, again on a road which is clearly not suitable for this and
- 6. Finally we do not consider that there is any need for this facility here as there are ample, well established premises with proper safe parking, between Becketts Farm and Mappleborough Green along the A435.



To: - Bromsgrove District Council, Burcot Lane, Worcestershire, B60 1AA.

Planning & Environmental Services

Planning Administration

The Council House

Burcot Lane

Bromsgrove

Worcestershire

B60 1AA



Dear Sir

Re:- Application for a street trading consent license by David Alcock at Broad Lane, Bransons Cross

I understand that complaints concerning the above should be addressed directly to yourself.

urging local authorities to have the trader referred to above removed and his licence revoked. I would like to lodge my own complaint to no doubt, that of many other local residents, in

not only unsightly but must present a health risk. The trader has also installed a portaloo which is left on the grass verge permanently. This is noise and rubbish left on the verges. Walking up the slip road is no longer an option. goods vehicles parked up in the slip road day and night, which leads to much more traffic to trees and bushes in the hedge row. We as local residents have to put up with many heavy the main A435 from the M42 and also very unsightly with 6 or 7 large hand painted signs tied The manner in which he advertises his trade is distracting in the extreme when driving along

road and then encountering vehicles either parked or turning having used the burger van. It is only a matter of time before an accident occurs with traffic leaving the A435 via the slip

it spoilt by street traders. the concerns and wishes of us local residents who take pride in our local area and do not wish I would urge you as a governing body to look very closely at this issue and take into account



Mr. John Davies,

Bromsgrove District Council, Planning & Environment Services,

The Council House,

Burcot Lane,

Bromsgrove

Worcestershire, B60 1AA

12th June, 2010

Dear Mr. Davies

Application for a Street Trading Consent by David Alcock called Ants Snacks

I wish to lodge the strongest possible objection to the above application. I am a local Street Trading Consents Section 4.1 and 4.2. resident greatly inconvenienced by what has happened in the last year as a result of Bromsgrove Council licensing the existing snack bar. I will limit my comments to your

4.1 Public Safety

(a)

Hygiene is very bad with a Portaloo open to vermin and food and rubbish left by people The slip road is for 2-way traffic except for the last 20 yards. The street trading has using the snack bar. blocked access on one side making the road a one way street. When vehicles that are verge. Traffic has also been held up while trucks are manoeuvring. passing vehicles, leaving nowhere for pedestrians except to jump onto a rough grass parked take up one side of the road and pavement, the rest of the road is taken up fully by

Public Nuisance

appalling string of signs encouraging them to leave the A435 to enjoy the parking! The from drivers using the snack bar and the overnight parking of trucks who follow the never ending string of vans and HGV's starting and stopping, litter deposited every day large for the road. already showing signs of wear and several street signs wrecked by trucks and lorries too heavy traffic also destroyed the road surface which has recently been replaced and is This is considerable – starting with a petrol generator running constantly and a

Needs of the area

uses the snack bar. The garage at Bransons Cross sells food and all other supplies The site has nothing at all to do with the local area. No local resident needs or

traffic on the A435 to pull off into a rural residential area for his commercial gain. It has including take-away food and hot and cold drinks. The trader is advertising for passing nothing to do with local residents only inconvenience.

Consultation

- (e) signs along the A435, I was verbally abused in a most offensive way and have not approached him since. I have approached the Applicant to question the look of the six or more street
- area and an intrusion to local residents. It does not enhance or bring any vitality to the The snack bar has no benefit at all to the local community only a degrading of the

How can litter and an old Portaloo compliment the character of the area not to mention would reject my proposal immediately. It is an eyesore and an insult to local residents. permanent Portaloo and I also know if I wanted to erect one on Broad Lane, the Council the ugly signs in the trees. I do not know of any other road-side trader who has a

cars and especially HGV's off a busy dual carriageway into a rural residential area. already exist, it is a business venture which obtains its turnover by drawing passing vans, The local community has no need at all for the snack bar, perfectly adequate facilities

with third world signs hanging from trees, HGV's constantly coming and going, all for provides no benefit or service to any local residents. the commercial profit of a trader who has nothing to do with the local community and road blocked off for two way traffic, litter, damage to road signs, a stretch of the A435 who used to enjoy the quiet rural setting. I used to take my grandchildren cycling and The road used by the trader is now a hazard for pedestrians, dog walkers and residents blackberry picking in safety. That is no longer possible. Instead we have noise, half the

a different problem on to local residents in Broad Lane and Blind Lane. I would also like The problems which previously existed here should have been resolved rather than dump then the purpose designed layby which was closed, should be repaired and re-opened. fly tipping, something which will grow and eventually have to be addressed by the to point our that the old closed off layby has become a dumping ground for rubbish and Might I suggest that if the Council feels the area needs a snack bar on the A435 South,

signs, the litter, the overnight lorry parking, the danger to pedestrians, the loss of local more than willing to do so. It is also very difficult to understand why a licence was ever If you would like me to visit you and present my serious objections in person, I would be of a single non-resident opportunist trader. It is not right. proper consultation with the local community. For what reason I ask? The sole benefit rural amenity, the expense of a new road surface and damage to road signs, without given to the trader in the first place and why the Council have acquiesced to the awful

I have annotated your Sections 4.1 and 4.2 to match my letter and concerns. Will you please acknowledge receipt of this letter before the due date – 21st June, 2010.

Yours sincerely,

<u>4</u>. 4. Criteria for Street Trading Consents

will consider the following factors: In determining an application for a Street Trading Consent, the Council

(a) represent or is it likely to represent, a substantial risk to the public and users of the highway? The Council will consider access to or from the trading site. of emergency vehicles, fire hazards, hygiene and the safety of things like important sight lines for CCTV cameras, requirements Public Safety does the location of the proposed trading site

(b) likely to represent, a substantial risk to public order? Public Order – does the street trading activity represent, or is it

(c) disturbance? nuisance to the public from noise, smell, litter or late night activity represent, or is it likely to represent, a substantial risk of The avoidance of public nuisance - does the street trading

a wishes to trade. concentration of street traders in the street in which the applicant in which the applicant wishes to trade, or if there is an existing traders trading in the vicinity (from shops or other stalls) in goods be granted where it is considered that there are already enough serve the needs of the area? of the area – are there enough other trading outlets to he needs of the area? A Street Trading Consent will not

アング

(e) Consultation - relevant responses from consultees

4.2 In addition the Council will consider the following general criteria:

the public and which enhances the area by bringing in new products The trader will be expected to provide a service which is a benefit to or adding to the vitality of the area;

good quality and complimentary to the character of the area; Trading Unit, including any associated equipment must be of

Tail

から

already adequate similar provision in the immediate area; Each application will be judged on the general needs of the locality; a

Unit or by customers visiting or leaving the Street Trading Unit; The effect on road safety caused by the siting of the Street Trading

The effect of any loss of amenity caused by noise, traffic or smell;

Tar D

Any existing Traffic Regulation Orders e.g. waiting restrictions; and

Any potential obstruction of pedestrian or vehicular access

BUILDING PRIDE

EQUALITY
FRAMEWORK
FOR LOCAL
GOVERNMENT

Tanworth-in-Arden Solilhull 13th June 2010

Dear Sir

David Alcock – Ants Snacks Application for a Street Trading Consent Bromsgrove District Council Broad Lane/Branson's Cross

Thank you for forwarding information in respect of the above. I would like the following comments to be noted when considering this application.

- The van is parked in the slip road from the A435 to Tanworth in Arden. Customers are from vehicles presents obstruction and new wear and tear. outside the area and the majority are commercial vehicle drivers. The signage on the A435 verge/footpath. The kerbs have recently had replaced and the driving and parking of these says 'HGV's OK' which results in vehicles up to this size leaving the A435 and parking on the
- established outlets. minutes of driving time from the location. The facility takes business from other licensed and articulated vehicles to park in the area. The area is well serviced by other outlets within The facility provides no enhancement to the area – it encourages commercial vans and
- a distraction and an eyesore to the area. Signage is of very poor quality – several hand written signs tied to roadside trees. These are
- There has been an increase in litter since the snack van started to trade.
- . spillage and health risks. There are no washing facilities provided. The portable toilet has been pushed over on a number of occasions with the associated

Yours sincerely 15 JUN 2010



Tanworth-in-Arden
Solilhull

12th June 2010

Dear Sir

Application for a Street Trading Consent Bromsgrove District Council David Alcock – Ants Snacks **Broad Lane/Branson's Cross**

to be noted when considering this application. Thank you for forwarding information in respect of the above. I would like the following comments

Hygiene and Safety

included a cleaning of the engine at a cost of £40. stop and speak to the owner of the snack van. The contents of the bowl (fat and bits of food) had to number of people around the snack van at the time I didn't feel it safe as a lone women driver to dirty water from the back of the van hitting the front screen of my vehicle. Given that there were a Whilst travelling on the slip road in October 2009 the snack van parked on the road threw a bowl of be cleaned from my car and the smell lingered for so long that I eventually had the car valeted which

could pose a danger to the driver and the travelling vehicle. drains would break health and safety rules. In addition the throwing of water on to passing vehicles My understanding is that the disposal of dirty water directly on to the road, or into public road

portable toilet is disposed of. The same unit has clearly been left unlocked with the door open over my experience of inappropriate waste disposal I would question how and where the waste from the The portable toilet has been pushed over with resulting pollution to the local environment. Given truck drivers are using when they stay overnight. night on more than one occasion. Without this I would question which toilet facilities the parked

but I trust will be considered as a clear indication of the lack of care the owner of the snack van has has been tidied up in recent weeks. The poor maintenance in the past should not be overlooked There has been a considerable amount of litter on the slip road in question, which we have all noted had for the local environment.

Public Safety

Many of the vehicles that utilise the snack facility park on the footpath - obstructing pedestrian danger to pedestrians wishing to use the footpath in order to reach the Cross and Bowling Green or access. I have noted that some vehicles now remain parked overnight which presents a greater the local shop

pose a danger to pedestrians. When the vehicles move, there remains considerable damage to the public footpath which could

whilst vehicles are parking/pulling away. This poses a danger to traffic both on the A435 or turning There have been occasions where the traffic coming off the A435 onto Broad Lane has had to slow the corner on to the slip road.

Needs of the Area – Travelling public

Within less than 3 miles of the Branson Cross/Broad Lane slip road on the A435 there are:-

- road from the slip road in question 3 garages with snack facilities and some with washroom facilities – one on the opposite side of the
- 3 pubs offering snacks and meals as well as washroom facilities (The Dog, The Cross and Bowling Green and The Rose and Crown) – one on the opposite side of the A435 from the slip road in
- 1 farm shop with meals, snacks and washroom facilities
- 1 restaurant The Portway

All of the above have appropriate and adequate parking

purpose built parking sites for vehicles using the facilities In addition there are 2 snack vans which regularly park on the A435 within parking bays which offer

of the trucks must pass before turning onto the A435 We are only one junction down on the M42 from a full motorway service provision which a number

again obstructing the footpath. are causing an obstruction. There are now chairs on the footpath providing seating for customers The slip road is not an appropriate parking area and the business and people/trucks visiting the van

Needs of the Area - Local Community

situated on our boundaries in Henley-in-Arden, Earlswood and Redditch. office which more than adequately serve the local residents – with many more facilities closely Arden and Beoley we also have 3 pubs/restaurants, 2 shops, a Saturday produce market and a post In addition to the facilities listed above which are already available to the residents of Tanworth-in-

and part of our community. The van has **taken the passing trade from local services** – services provided by our local residents,

support this application I am not aware of anyone in the local community that use this facility, nor anyone that would

Public Nuisance/Consultation

long for the Council to address the question of an unlicensed business trading on the side of a road Yet in the case of Ants Snacks this business appears to have been allowed to site itself on a stretch of As a company director both my company and I am bound by law to comply with current legislation. In addition to the above I would like to express my considerable disappointment that it has taken so road without proper consent and without the agreement of local residents. It has now fallen to

individuals to protest and hope that the Council will support their rights over and above an individual who has clearly been in breach of the law on a number of counts.

the afternoon. If the Council refuses to act to prevent businesses simply setting themselves up themselves on the same slip road as appears to have happened recently. without due consideration for the law, then what's to stop a number of other businesses setting Finally, on Saturday the 5th June the Chuck Wagon was parked on the same slip road at 3.00 pm in

The signage on the A435 is distracting and unsightly and I would challenge anyone to suggest that any permissions granted. it is appropriate or in keeping with any residential area. Again I assume this has been placed without

the democratic rights of the local community will be respected in this matter. I hope that my comments and those of other residents will be given appropriate consideration and

Yours sincerely

Tanworth in Arden Solihull. Warks

16th June 2010

Mr. John Davies

Planning and Environmental Services

Bromsgrove District Council

The Council House

Burcot Lane

Bromsgrove

B60 1AA



Dear Mr. Davies,

STREET TRADING APPLICATION

We wish to object to this being granted. With reference to Ants Snacks application for a street trading licence.

can also be accessed from Broad Lane. (1) Parked on a slip road off the A435, south at Bransons Cross, which

to exit the slip road, thus creating the potential for a major accident. When two 40 foot HGV's are parked up it is very difficult to turn round

also has toilets, therefore it doesn't need a portaloo left in the hedge (2) There is a garage accross the junction which already sells food and 24/7.

We think that it is a very inappropriate site for street trading. (3) There are also many rough painted signs, of the A435, in the hedgerow and nailed to trees which are very unsightly in this green belt area.

Yours sincerely,



Tanworth-in-Arden

SOLIHULL, W.Mids

17th June 2010

Bromsgrove District Council
Burcot Lane
BROMSGROVE

Worcs, B60 1AA

Dear Sirs

Re: STREET TRADING APPLICATION – D.Alcock ANTS SNACKS, BROAD LANE

reasons:-As residents of Broad Lane, we object most strongly to the above application for the following

H.G.V.s and others parked actually on this slip road is very dangerous. time for exit onto the road to Solihull/Beoley and to find once leaving the A.435 that there are The slip road from the A.435 at Bransons Cross is very sharp and not much notice is given ahead of

of traffic leaving the A.435. food etc. from this van? Surely they are in great danger as they may inadvertently step into the path Emergency vehicles, which could be coming along the A.435 at speed to emergencies, would have to negotiate this area very carefully indeed. What about pedestrians who are purchasing drinks,

clearing everything before closing down each day). countryside here and rats are likely to be attracted to any dropped food etc. (hopefully this person is hygiene issue along with the litter which inevitably follows this kind of outlet. We are in the Another great concern is the portaloo which accompanies this snack bar which could also be a

an eyesore in the locality. This snack bar does not enhance the area in any way and does not benefit us either apart from being

from the slip road off the A.435 as soon as possible This is not the place for a Snack Bar and we hope that you will remove this unregulated street trader





Burcot Lane, The Council House, Planning & Environment Services, Bromsgrove District Council, Mr. John Davies,

Bromsgrove

Worcestershire, B60 1AA


15th June, 2010

Dear Mr. Davies.

Application for a Street Trading Consent by David Alcock called Ants Snacks

all the signs. (mentioned in my first letter) he was abusive and said Bromsgrove Council had approved the Council will do something about this. During my only conversation with the trader more signs which are much larger and even more hideous and garish than before. last night and to my astonishment and dismay all the small signs have been replaced by After posting my objections to the snack bar application for Broad Lane, I drove home Surely

remove them if the Council has not granted permission for them? sure you will insist on their immediate remove. May I also ask if residents are entitled to I cannot believe this to be true and urgently request you examine the new signs. I am



Bromsgrove District Council
Planning & Environment Services
Planning Administration
The Council House
Burcot Lane
Bromsgrove
Worcestershire B60 1AA

Tanworth in Arden

Date 14/6/10

Re: Street Trading Consent Ants Snacks, Broad Lane, Bransons Cross.

Dear Sirs,

above trader. I wish to submit an objection to the proposed re-license of the

character of the area. residents. In no way can it be considered to be complimentary to the public and of no benefit whatsoever to the local community and near by The trading unit does not enhance the area and is of little benefit to the

movements making a late exit from the main road to the unit. The unit produces litter, noise and on occasions, hazardous vehicle

Yours sincerely





Mr John Davies

Planning and Environmental Services

Bromsgrove District Council

The Council House

Burcot Lane

Bromsgrove

B60 1AA

Dear Mr Davies

STREET TRADING APPLICATION

I object to the street trading licence application reference to a mobile roadside snack bar apparently known as Ants Snacks situated on Broad Lane, Branson's Cross on the slip road just off A435.

toilet that is now left there overnight. In addition, the presence of the mobile snack bar uncharacteristic of this residential area, could be allowed to continue. place. I am appalled at the prospect that this street trading, which is completely encourages HGVs and others to park overnight in a wholly unsuitable and dangerous We live on Broad Lane, very close to where this mobile vehicle parks and the portable

Specifically, the grounds for my objection are:

Road safety

- this could lead to distraction and accident as HGVs and others seek the exit. There are several unsightly signs on the main trunk road A435 travelling South and
- Ö are left overnight. warning of the snack place and the line of parked vehicles. Some of these vehicles vehicles exit from A435 (a fast road) onto the slip road where there is no proper The parking of several vehicles on the slip road could lead to real danger as
- ç, Emergency vehicles leaving A435 South or turning there to take the A435 North could be impeded by the parked vehicles.

Cont'd/....

Mr John Davies Page 2

2. Safety – public health and hygiene

a portable toilet. We cannot see how appropriate food hygiene can be maintained at a roadside site with

3. Need for the trading

- travelled only six miles from the Birmingham City boundary where there are many facilities. Many long distance travellers will have come from M42 just a mile away North on A435. For those who have travelled East on M42, they will have just passed a service area as they come to the A435 junction. Those who were reasonable proximity. travelling West on M42 will have found service centres on M40 and M42 within There is absolutely no need for this facility. Travellers on A435 South will have
- Ö subject of the application). The garage has a toilet and sells sandwiches and snacks, chocolate bars and similar as well as petrol and a full range of convenience There is a garage at Branson's Cross (just across the road from the site that is the store type items.

4. Damaging the character of the area

presence of this street trading outlet at this location is completely out of character for It is completely inappropriate to have vehicles parked overnight at this site. The the series of signs painted on to rough sign boards and fastened to trees along A435. The temporary toilet and the snack bar itself are ugly and damaging to the area as are

I would like to register my objection to the application for a street trading licence

Yours sincerely



D



Mr Tom Phelan

Licensing Assistant
Bromsgrove District Council
Planning and Environmental Services
Planning Administration
The Council House
Burcot Lane
Bromsgrove
Worcestershire

Wednesday 9 June 2010

Dear Mr Phelan,

Application for a Street Trading Consent, Bromsgrove District Council David Alcock, 'Broad Lane', Branson's Cross

I write in respect of the above application and the undate letter of information sent to me by your predecessor, John make a representation on the basis that I am a resident in the area. application on and the undated, hand predecessor, John Davies. hand I wish delivered,

With the information you enclosed. public safety, continuing regard to trade at the Ç and Section also a number 4 ᅌ stated the e policy, location of the criteria contained S my encompassed within subsection principle objection in paragraph 4.2 of to Alcock

I have lived in Blind Lane, Warwickshire, since 1975 and have a good general knowledge of the area and also a knowledge of the history of the locality over the last 35 years.

and road traffic legislation. road traffic public I have 35 years experience as a safety issues. accidents, I have . s, the investigation police officer, with part of that time engaged in comprehensive of accidents knowledge by the of the esn of mathematics causation of.

THE LOCATION

to that time the road from Hockey Heath to Beoley met the crossroads where the *Cross and Bowling Green* public house is situated. Evesham) Road was greatly modernised that time the are no doubt aware, in the and made early 1970s into a the met the dual carriageway. Prior A435 (Birmingham A435 at

Blind Lane. Broad Lane and Beoley Lane met at the Warwickshire boundary, adjacent to

The slip road off the dual carriageway, where maps as **Beoley Lane**. Mr Alcock trades, S referred to on

The A435 has has a notorious history. There have been many motorist and pedestrian deaths at its junction with Beoley Lane. The road is marked with commemorative crosses, and annually, with bunches of flowers to denote the anniversaries of those who have lost their lives. If you require it, I can provide details of the deceased.

redesign the road following another pedestrian death. It was decided by the Highways Authority, which until recently had responsibility for the road, to seek to do everything possible to discourage persons on foot from being anywhere near the location, and a new footpath was built under the road bridge to seek to by all means. pedestrians attempting to cross the road at that location be discouraged a public meeting was held at the location to protest about plans to the road following another pedestrian death. It was decided by the Authority, which until recently had responsibility for the road, to seek

the hedge next to where the sandwich van presently trades. The sometimes accompanied by a collision with a lamp post at the lamp post has spent a long period of it's time felled Traffic uses the A435 at great speed, often in excess of 80 mph. The resultant crashes are spectacular and often involve many vehicles. The Highways Authority have acknowledged that the slip road that feeds traffic off the A435 onto Beoley reinstatement. towards planned today. Hockley It is too short and often causes vehicles to overshoot into Heath would not be sanctioned for approval if post at the location. overshooting is and awaiting

present it is lying on it's side after being the casualty in a recent collision. occasions to help the Situation. It has been delivered on at local occasions to my knowledge. An illuminated 'keep left' bollard stands in front the 'keep left' sign as a further warning of the sharp bend. The bollard has be knocked from its base on numerous occasions by cars overshooting the turn. A reflective barrier of 'turn left' arrow markings was instated there in 2000 in an attempt to help the situation. It has been demolished on at least three situation. bollard has been front of

When the location was a quiet crossroads, and for many years redevelopment, the field on the right when exiting the A435 was used horses. Evidence of it's use remains in the form of animal shelters. for after the to graze

way road to enable access into the field. Later when a water pumping was built on land adjacent to the field, the two-way nature of the road access to the facility from Broad Lane. Both the owner of the pumping access to the facility and the field have It was decided that the slip road would remain for most of its length as way road to enable access into the field. Later when a water pumping regulations. statutory rights to access owner of the pumping their property under present

THE STREET TRADER

Mr Alcock tried various sites along the A435 before settling on Beoley Lane. Invariably the sites he chose showed no respect for his own or his customer's safety. They were an obvious danger to other road users. He has used the present site for approximately 18 months. He has erected numerous illegal road signs advertising his wares along the A435 and in Broad Lane in an attempt to generate business.

placed on the highway. Maintenance As you are aware, the the Traffic Signs Regulations and General Directions out the criteria for signs on the highway and local councils are firm in their relating to such illegal signs. Page 10 of Worcestershire Highways Policy clearly sets out what the county will do =; illegal signs 2002

Advertisements) Regulations 1992. Any person contravening the legislation is liable on summary conviction to a fine, currently not exceeding £2500. This was recently increased under the provision of the Antisocial Behaviour Act 2003. In the case of a continuing offence there is £250 for each day on which the offence continues after conviction. Under Section 132 of the Highways Act 1980 it is an offence for any person to paint or in anyway inscribe or affix any picture, letter, or sign on the surface of a Highway, any tree, or structure without consent of the Highway Authority. If guilty of an offence the person can be liable to a fine of up Under Section 224 of the *Town and Country Planning Act 1990* it is an offence for any person to display an advertisement in contravention of the regulations. The relevant legislation is contained in the *Town and Country Planning (Control of the Town and Country Planning Control of the Country Planning* to £1000, in the case of a second offence up to £2500.

distraction to road users. Mr Alcock has placed numerous signs on the highway during his tenure at the location. The signs have attracted criticism, anger and calls for action from the local Parish Council and residents in the area. They have been removed by the council from time to time and Mr Alcock has always promptly replaced them. They have advertised illegal parking for HGVs, they contain opening hours for the business and are hand written and difficult to read. They are undeniably a dangerous distraction. Illegal road signs, placed in non-obvious locations at irregular heights do cause

In the beginning, the signs were erected on the highway verge at below headlamp level. They were close to the road edge and affixed to sturdy scaffolding poles driven into the verge in such a manner as to cause a very serious multi-vehicle collision if a vehicle had hit one and been deflected back onto the carriageway. The signs have been attached to trees on private land attached to fences. the beginning, unc the carriageway. The signs have been to the highway, to lampposts, and on the public highway

A year ago one such sign was affixed to the fence alongside the bridge where Penn Lane crosses the A435. The person fixing the sign advertising the 'Snax' van no doubt accessed the location via the embankment down from Penn Lane. The sign was removed by the authorities and was quickly replaced. After erecting the second sign at that location, the item was booby-trapped by having its others. an accident were to occur on the A435 at this location, the handrail is to assist persons to leave the scene. This may occur during the hours of darkness. To coat it with sticky paint is a testament to the disregard he has for the safety of edges painted painted with anti-vandal paint, a tripwire sited in the grass of the setween what looked like two tent pegs and the handrail down to ewas also coated in anti-vandal paint. Evidence of this remains today of this remains today. If the handrail is to assist slope

all of the signs were removed by council employees but the sandwich vendor replaced all of them overnight. Indeed, to observe some of the signs, it must be apparent that considerable effort has been employed in their erection. It is impossible to argue they to not represent a distraction and hazard for road users along this location. I have personally witnessed on several occasions, drivers are being distracted while trying to read them. er protestation through official channels by residents of the signs were removed by drifting in this location. I have personned the arriageway when passing the in the carriageway when passing them. signs, indicating to and the parish council,

impossible Mr Alcock sites his van on the opposite lane stopping to buy his produce park in e for the owner of the field to access his to vehicles leaving the slip the same lane. Often property as the vehicles road. park

length of the lane. across the gateway to the field and indeed, on occasions, occupy the whole

done that in the recent past. He also used to place a large flag at the road edge of the A435 but has

down wood chippings. He sets out chairs for customers to sit on and has portable toilet for customer use. He has modified the verge (highway property) by clearing an area and sited a putting

The toilet has been pulled over on several occasions, and at least twice pulled into the carriageway at night. The nearby public house is the scene of periodic rowdy behaviour and its patrons may have been responsible for this as a prank on their way home but nonetheless it represents a considerable danger to vehicles who exit the A435 at speed and turn the sharp bend to be confronted by the toilet on its side in the roadway.

The farmer who owns the field has complained about being unable to cut his hedge due to the presence of the toilet. When it is emptied periodically, a wagon has to back up towards it to suck out its contents. This involves the vehicle being parked briefly across the entire slip road. I have witnessed this on at least one occasion. The toilet should not be allowed to be sited there at all. It placed without permission. represents an environmental eyesore and tangible danger and was, I assume

sizes enter Beoley Lane from Broad Lane and drive along the opposing carriageway to the slip road traffic which they are legally entitled to do. They park, use the facility and then have to do what often amounts to a five point turn at a point just around the sharp bend for vehicles exiting the A435, to leave the location. They have no choice but to do this. Large articulated lorries also enter Beoley Lane from Broad Lane, but they have to reverse out. The two road signs have both recently been demolished, presumably by vehicles road signs have both recently been demolished, presumably by reversing at the location. One has been replaced, the other remains damaged. Throughout the times Mr Alcock operates his vending operation, sizes enter Beoley Lane from Broad Lane and drive along traffic of

manoeuvre. The act of leaving the A435 to nave a samurant of leaving the Act of leaving the A435 to nave a samurant of leaving to cross Broad rejoining the dual carriageway means that long vehicles have to cross Broad Lane. This has been the cause of a couple of accidents in the last two years. If

junction. carriageway to visit the garage on newspapers and a wide selection of noticeably who park for the increased pedestrian sandwich personal van the traffic periodically opposite at and this e carriageway, which household items. Thi walk notoriously across dangerous the This sells dual

The lack of any apparent policing of the location(Beoley Lane), nor any carriageway signage has resulted, for the first time in thirty years, lorry drivers parking overnight at the location, again denying access to the owner of the field. The field has been littered with rubbish discarded over the hedge. The site has also become an occasional fly-tipping spot for builders' rubble, old carpets etc. You should have records of the occasions when this has had to be cleared away.

damaged The act of lorries the road surface to continuously stopping the point when and pulling away from this location had it became unusable. Again, records

at Worcestershire Council will show the date in the recent past, (and no doubt the cost) when this surfacing work had to be redone. All of the replaced kerbing has now been damaged by lorries visiting the sandwich van and parking overnight. I have counted 18 damaged kerbstones which had been replaced only a few months ago.

therefore avoid the reversing manoeuvre. I have witnessed this recently on two occasions. onto the Articulated vehicles A435 icles are also now starting to park on the southbound slip road in order that the occupants can walk to the sandwich van and

wedged in a hedge, a broken-up road surface, damaged executing dangerous turning manoeuvres, litter, fly-tipping cooking fat. This occurs within 500 metres of residential dwellings. creating road is in effect an important 'gateway' to the county of Warwickshire the first impression for its users, of illegal signage, an illegal toilet broken-up road surface, damaged road signs, rning manoeuvres, litter, fly-tipping and the smell vehicles

under 80 miles per hour would be welcomed. Overshoot accidents should be monitored and consideration to the installation of rumble strips and or extending the slip road where it runs alongside the dual carriageway. Any form of enforcement to seek to keep traffic on the A435 to The Highways Authority produced guidelines on what makes for an ideal rest stop but this location does not come close. This section of Beoley Lane should be designated and signed as a clearway and access to the road from Broad Lane should be restricted to access for the field, maintenance such as hedge cutting and access to the water pumping station. More significant signage needs to be in place to discourage pedestrians from crossing the A435 at this point.

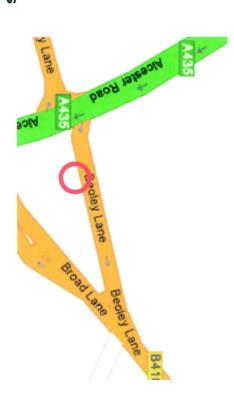
any form of pedestrian presence whatsoever. This is a proven dangerous location with the potential for fatality and the presence of people on foot should be deterred at all costs. I ask you to very closely consider **rejecting the** application and for Worcestershire Highways to immediately designate the slip In my opinion this is not, under any circumstances, a suitable location for food vending, toilet emptying, overnight lorry parking, fly tipping, litter dumping or any form of pedestrian presence whatsoever. This is a proven dangerous road as a clearway, as it has already done on the opposite carriageway. tipping, nuc a proven

Yours Sincerely

Application for Street Page 1 Consent: - David Alcock

Location: Beoley Lane

The location is Beoley
Lane, not Broad Lane as
mentioned on the
application. The red circle
shows the location of the
trader who has been at
this site for 2 years.



David Alcock: Illegal Signs

causing an accident through distraction due their location and illegibility. Earlier signs also advertised car parking for HGVs. Presently 7 signs herald the approach of the 'Snax Bar.' For two years the A435 has been plagued with an assortment of handmade signs that are distracting and unsightly and constitute a criminal offence under **Section 132 of the Highways** by the council and were replaced immediately by Mr Alcock. The signs are easily capable of Act 1980. Below is a collection of the latest ones. Some 2 dozen have already been removed















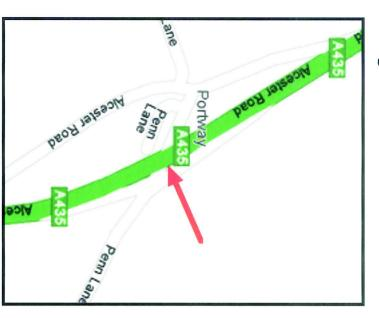


Application for Street Trading Page 2 Consent: - David Alcock

David Alcock: Illegal Signs - Anti-Vandal Paint

A number of the signs illegally placed on the highway are painted with ant-vandal paint to deter their removal. The sign shown to the right has the thick, sticky paint surrounding its perimeter.

David Alcock: Illegal Signs - Anti-Vandal Paint A435 - Penn Lane Bridge







For some months, Mr Alcock displayed a sign on a wooden fence alongside the bridge over **Penn Lane.** In addition to the edges of the sign, anti-vandal paint was also applied to the top hand rail of the fence. In the event of an accident close to the bridge, motorists would need to use the hand rail to assist themselves to leave the carriageway. No doubt the person fixing the sign wanted to deter its removal, but also created a hazard by vandalising the fence. Although the sign has gone, the hand rail is still painted with the sticky gunk.



Application for Street Trading **Page** Consent:-David Alcock

David Alcock: Environmental Issues -Gateway to Warwickshire.

impression for travellers entering the county and the prestigious village of Tanworthimportant gateway to the county of Warwickshire now bears numerous scars and the in-Arden. van, portable toilet, plastic chairs, fly tipping, damaged road surface and kerbing, hedges blown with litter and damaged road signs create a very negative first The presence of Mr Alcock's sandwich van has resulted in a blight on the area. This

Beoley Lane is a two way road for part of its length to permit access to a farmer's field and a water pumping station. It should be a clearway, other than for this essential access.

This unsightly scene is only 500 metres away from residences





The road surface was repaired as recently as 6 months ago after being chewed up by lorries pulling away from the location. The new kerbing is, in almost every instance smashed as a result of the lorries driving onto the verge. The toilet is often pulled over and left in the road.

Two signs at the Broad Lane end have been damaged due to lorries reversing.



Application for Street Trading Consent:- David Alcock Page 4

David Alcock: Dangers created by the presence of street trading.

in excess of 80 mph. When accidents occur they usually involve excess speed and result in multiple pile-ups and death. The A435 at this location is a very fast moving dual carriageway. Traffic regularly travels

of a petrol station on the opposite carriageway that sells almost every amenity. This particular location is notorious for deaths of pedestrians due mainly to the presence

In 2000 after a spate of deaths and serious injuries, the highways authority sought to the central reservation and constructing a footpath under the road. remove the presence of persons on foot by closing an opening in the crash barrier on

seeking to slow down motorists were placed at this location in 2000. Vehicles exit the A435 too fast and often crash at the end of the slip road. Road signs

that would otherwise not be there and encourages pedestrians to cross to the garage The presence of the sandwich van and toilet puts persons on foot at this dangerous stop

and a water pumping station. It should be a clearway, other than for this essentia Beoley Lane is a two way road for part of its length to permit access to a farmer's field

Road signs and the lamp post at the location are regularly hit by speeding motorists who overshoot the end of the slip road







Vehicles
visiting the
vendor
regularly enter
from Broad
Lane and
have to do 3
or 5 point
turns to exit.
Lorries often
reverse out
and damage
signs



This page is intentionally left blank

Dea S.x. Broungion Joshich Comme PLANSING & ENRIPER - WENT

17 JUN 2010

Theek hading Consent Brease Jane Blamons X

Equing field and respite. parking of thous on the Stip road of the A 433 file.

between Tanworth and Orlanball Kins from Station. In has been reconsenced Since a layby off 1435

I have often som privato autos actering this so road from the other direction off Broak four. , he parked believes are a lagred and fulken

Then and Notice to remain with of course no earl at the

Your Kaly

Page 70

Handdewiered 17/6/10

Tanworth-in-Arden Solihull

16th June 2010

Tom Phelan
Licensing Officer
Planning and Environmental Services
Planning Administration
The Council House
Burcot Lane
Bromsgrove
Worcestershire
B60 1AA



Dear Mr Phelan

Objection – Application for Street Trading Consent David Alcock, Broad Lane, Branson's Cross

Residents Action Group established in opposition, I first registered our objection in October unregulated burger van in the slip road off the A435 towards Broad Lane. As Chair of the residents in Blind Lane and Broad Lane and the wider community continue to object to the affording us the opportunity to lodge our objections – it means a lot to us all as many Firstly may I thank you on behalf of the local community for your communication to-date and 2008 (see copy of email to Councillor Atkinson).

requested, contacted them and afforded them the opportunity to object to the application refers to West Mercia Police also objecting (refer to attached email). I trust that you have, as Walton from Warwickshire Highways who has communicated his objection to the signage and In recent communications with yourself, I asked that you make direct contact with Mike

slip road as suitable for HGVs. Your records will show that the road has been resurfaced in road was not used for HGV parking prior to the arrival of the street vendor in October 2008. The issues tabled then have worsened and indeed, as I type at 2100hrs 16/6/10, there are 3 HGVs, nose to tail, parked up for an overnight stay. I can categorically state that this slip knocked over and flattened last year and both incidents are attributed to HGVs negotiating today, you will see road signage on the bend at Broad Lane damaged. that time due to significant deterioration attributed to the HGVs. If you conduct a site visit The trader has completely changed the landscape of the local community by advertising the Another sign was

strength of feeling and opposition from the day the trader arrived championed community policing and wish to convey to you in the strongest terms the notified that Bromsgrove District Council is currently reviewing all street traders, the local community wish to voice their concerns. I too wish to formally voice my objection as I have the inappropriate signage posted along the A435 advertising the slip road as suitable for HGV have the vendor properly licensed and moved to a more suitable location. Having been parking. The slip road and kerbing has deteriorated and we have petitioned for a long time to Associated with such activity is the placement of the permanent portaloo on the highway and

every turn, compounded by the lack of ownership and accountability by the relevant residents. I attach a very very small snapshot of the communications tabled on behalf of local authorities/agencies locals for 20 months now. We have campaigned tirelessly and been met by a brick wall at plead you to seriously consider the strength of local feeling and the effect this has had on the We are delighted to have been consulted in the application process and I

required. The most notable objections are as follows: refer to the criteria set by which to object and am prepared to provide personal testimony if and champion neighbourhood policing. As a resident affected personally by the trader, I a large neighbouring Police Service whose vision is to respond to the needs of our customer This is our one chance to have a say on the local environment. I am a Senior Police Officer in

4.1 (c) - The avoidance of public nuisance - does the street trading activity represent, or is it likely to represent, a substantial risk of nuisance to the public from noise, smell, litter or late night disturbance?

photograph of HGVs parked up for May bank holiday weekend. This is now a daily almost without exception HGVs are parking overnight because he advertises the slip road as suitable for HGV parking. In the mornings the slip road is utilised by many, many parents occurrence due to the trader advertising the location. waiting to happen. parking to drop their children off for the school coaches. The abundance of HGVs is a disaster on many, many occasions during the night, the smell from the portaloo is disgusting and Response: the litter is often very noticeable, the portaloo has been knocked over The noise and emissions are not welcomed either. I attach a

applicant wishes to trade, or if there is an existing concentration of street traders in the street already enough traders trading in the vicinity (from shops or other stalls) in goods which the 4.1 (d) - Needs of the area - are there enough other trading outlets to serve the needs of in which the applicant wishes to trade. the area? A Street Trading Consent will not be granted where it is considered that there is

site and parking bays on either side of the dual carriageway to accommodate HGVs. at 0530hrs for breakfast to accommodate the haulage business. There is ample parking on the A435 is exactly 1.2 miles from the trader referred to in this objection. ample parking and there is no impact on local residents. There can be no justification for the trader is not utilised by the local community. confirmed. It is easy to access the one on the opposite side of the carriageway, there is opposite side of the carriageway is owned by the same vendor but this cannot be street trader on the opposite side of the carriageway. Some residents believe the one on the trader in the slip road towards Broad Lane. Response: - there is a 24 hr garage facility directly opposite and there is a 2nd identical The Rose and Crown Public House, situated on The pub opens

4.2 Other criteria:

enhances the area by bringing in new products or adding to the vitality of the area. The trader will be expected to provide a service which is a benefit to the public and which

being provided to locals and there is significant objection. have been blighted by the constant stream of HGVs and litter. In no way does this trader add value to the local community - our lives The service is not

complimentary to the character of the area. The trading unit, including any associated equipment must be of good quality and

and is not conducive to the local community. The permanent placement Response: The amateur signage is unprofessional, stuck to trees on the highway

be noted that there are no washing facilities. I have, however, seen the trader throw his slops onto the highway regularly and local residents have witnessed this also. The trading unit has a large black board advertising "SNAX" and the unit has amateur signage along the A435 which adds insult to injury given he knows there have today been informed that in recent days, he appears to have added to his character for the area and residents are willing to provide such a testimony. highway for the comfort of customers. In summary, such a trader it totally out of flags waving to attract custom. Plastic tables and chairs are often placed on the is strong local objection. any of the residents spoken to, ever seen this portaloo being cleaned and it must stream of vehicles seeking to utilise the facility and an eyesore. Never have I, nor to the area (despite the views of Mr Goundry). It is totally out of place, attracts a of a blue portaloo on the highway cannot in any way be considered complimentary

by the book and rely on your sound judgement in this matter. the letter, the criteria and gave up a whole weekend as a small group to knock all the doors of those affected and invite them to voice their concerns. We have done everything we can, consent/licensing for this trader. Please help us police the local community. We photocopied The above strongly evidences the unsuitability of the application for street trading

you to listen to our concerns and refuse the application. community and as a resident of Blind Lane near to the junction with Broad Lane, I plead with The trader is not local, is licensing by Birmingham, has impacted significantly on the local

Worcestershire and a sample photo referred to above. County Councillors, Dr George Lord, the Parish Council, Highways (both Warwickshire and Attached is a small sample of our efforts to-date, including communications with Local and

would make a real difference locally to our quality of lives if you relocated this vendor and declined his application. evidence of the above if required. We genuinely have our fingers crossed for the 21st June. I am happy to act as the single point of contact for the community and will attend and give Ħ

decision so that I can communicate it to local residents. As Chair of the group, can I please ask that I am contacted on 0 with the

Thank you

Protecting our Community – Our only chance!

Dear Neighbour

take 10 minutes to support us! criteria referred to at 4.1 and 4.2 and submit an objection in writing by 21st June (see attached for address). Please overnight). We only have this one opportunity to oppose the re-license. we have opposed the signage along the A435, the portaloo on the highway and the parking of HGVs (many off the A435 towards Broad Lane. We have campaigned for 2 yrs to have this vendor removed. During that time A small group in Blind Lane have been working tirelessly to remove the unregulated street trader from the slip road Please support us by referring to the

Blind Lane Residents Action Group. Our email address is

Dear Sir or Madam,

Application for a Street Trading Consent Bromsgrove District Council

which can be viewed on Bromsgrove District Council web site. A Street Trading Consent Policy was adopted on 20th January 2010, a copy of

equitability for all traders and to improve service provision. This has been adopted in order to regulate this type of activity, to ensure

representation. proposed location of the trading site must be consulted and may make a The policy states that the owners/occupiers of any properties near to the

l attach details of such an application

policy and will need to be considered when making any representation. The criteria used when determining any application is outlined in section 4 of the

The determination period is 28 days upon receipt of the application

Should representations be made the matter will be heard by the Licensing Sub Committee for a decision.

Yours sincerely,

John Davies Tompholon
Licensing Assistant
Planning and Environment Services



as the An application has been submitted to LICENSING AUTHORITY as follows:-**Bromsgrove District Council**

Type of Application: Street Trading Consent

To Trade between the hours of: Monday to Saturday – 07:00 – 15:00

Name of Applicant: David Alcock

Premises: Ants Snacks

Address of Premises: Broad Lane, Branson's Cross

this application may be Bromsgrove Service Centre between: District Council, Burcot Lane, Worcesterchire, B60 1AA. The application may person wishing to lodge a representation concerning send this, in writing, to viewed at Licensing Surgeries Bromsgrove

Tuesday 01:30 - 02:30 Wednesday 09:30 - 10:30

Friday

09:30 -

10:30

Authority by the following date: 21st June 2010 Any such representation must be received by the Licensing

4. Criteria for Street Trading Consents

- 4 will consider the following factors: In determining an application for a Street Trading Consent, the Council
- (a) of emergency vehicles, fire hazards, hygiene and the safety of things like important sight lines for CCTV cameras, requirements represent or is it likely to represent, a substantial risk to the Public Safety - does the location of the proposed trading site access to or from the trading site. and users of the highway? The Council will consider
- **b** likely to represent, a substantial risk to public order? Public Order - does the street trading activity represent, or is it
- <u>C</u> activity represent, or is it likely to represent, a substantial risk of nuisance to the public from noise, smell, litter or late night disturbance? The avoidance of public nuisance - does the street trading
- (d) concentration of street traders in the street in which the applicant in which the applicant wishes to trade, or if there is an existing traders trading in the vicinity (from shops or other stalls) in goods be granted where it is considered that there are already enough serve the needs of the area? A Street Trading Consent will not Needs of the area - are there enough other trading outlets to wishes to trade.
- (e) Consultation - relevant responses from consultees

4.2 In addition the Council will consider the following general criteria:

- the public and which enhances the area by bringing in new products or adding to the vitality of the area; The trader will be expected to provide a service which is a benefit to
- . good quality and complimentary to the character of the area Trading Unit, including any associated equipment must be ೦್ಲ
- Each application will be judged on the general needs of the locality; Street Trading Consent will not normally be granted where there already adequate similar provision in the immediate area;
- 9 The effect on road safety caused by the siting of the Street Trading Unit or by customers visiting or leaving the Street Trading Unit;
- The effect of any loss of amenity caused by noise, traffic or smell;
- Any existing Traffic Regulation Orders e.g. waiting restrictions; and
- . Any potential obstruction of pedestrian or vehicular access





Windows Live

Home Profile People Mail Photos More ▼ MSN ▼

Hotmail

sharongoosen@hot...

Inbox (32)

Junk (7)

Drafts

Sent

Deleted (17)

Manage folders

Add an e-mail account

Related places

Today

Contact list

Calendar

Find it easily. Email it instantly.

New | Delete Junk | Mark as ▼ Move to ▼ |

🏠 Available ▼ | Options

Search the web

Reply Reply all Forward

the A456 to Ullenhall Lane Trading on the highway on the slip road from

worldwide. malware atta has blocked Internet Expl

Hello Sharon,

response Your recent email to Dr Lord, Leader of Worcestershire County Council, has been passed to me to investigate and provide a

Authority on the 14th May and this task has now been passed to Tom Phelan, <u>Licensing Officer</u> at Redditch Borough Council, Tele No 01527 re-licensing task but I have been informed he leaves the Council. John Davies of Bromsgrove DC was heading up the procedure now being implemented by Bromsgrove District removed from the slip road by way of the new re-licensing As you are aware we are trying to get the trader in question I have recently emailed

waiting for a reply. of when the trader could be moved subject to Bromsgrove's Tom for an update as to what is happening and an indication Licensing Committee agreeing to this action. To date I am

maintenance problems caused by the trading activity at this a license to trade on the highway. re-licensing procedure then we would object to the granting of respective Authorities are consulted as part of Bromsgrove's site. I can confirm we both agreed that if and when our West Mercia Police to see at first hand the traffic and highway road in the company of a Traffic Management Officer from On a separate but related matter, I recently visited the slip

I will contact you further when I have received information Bromsgrove/Redditch District Council.

Kind regards,

Mike Walton (County Highways Liaison Engineer, Bromsgrove)

X

Confidentiality Notice

http://by117w.bay117.mail.live.com/mail/InboxLig**和egge**x**孙**子2003623562

Windows Live

Home Profile People Mail Photos More▼

NSN ▼

Search the web

New | Delete Junk | Mark as ▼ Move to ▼ |

ቆ Messenger 🔻 | Options

Microsoft

Inbox (3)

residentsagainstcarb...

Reply Reply all Forward |

Hotmail

Junk (1)

Drafts (1)

Sent

Deleted

Letter

Manage folders

Add an e-mail account

Related places

Today

Contact list

Calendar

Hotmail*
The latest in SPAM protection •

Attachments, pictures, and links in this message have been blocked for your safety. Show content

Toilet on Main highway

From: Dave White

You may not know this sender. Mark as sale |

Mark as junk

Sent: 05 May 2010 10:14:47

To: I sqov.uk

WITHOUT PREJUDICE

Dear Mr. Goundry

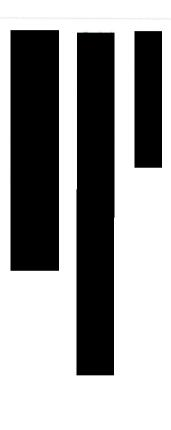
investigation? I would appreciate your attention to the matter and your feedback after your Branson's Cross for the past 12 months? issues arising. Why have you allowed this in the slip road off the A453 at leakages into water courses from such a facility and any other health and safety permanently on the side of the main highway without planning permissions. I also understand that your council would be held responsible for effluent I would like to point out that I believe it is illegal to position a portable Toilet

persona

has a

Thank you.

Kind Regards,



You are invited to see our range or Buy On-Line anytime at

Registered in England 3888676

© 2010 Microsoft | Privacy | Terms of use

Reply Reply all Forward | Delete

Account | F

Windows Live

Home Profile People Mail Photos More▼ **MSN** ▼

New | Delete Junk | Mark as ▼ Move to ▼ |

💒 Messenger 🔻 | Options

Search the web

Hotmail

residentsagainstcarb..

Inbox (2)

Junk (1)

Drafts (1)

Sent

Deleted

Manage folders

account Add an e-mail

Related places

Today

Contact list

Calendar

Chat and email from your inbox • Hotmail[®]

Reply Reply all Forward |

blocked for your safety. 🥑 Attachments, pictures, and links in this message have been Show content

sliproad off the A435 RE: FOI 2838637 cost of road re-surface for the

From:

Sent: 20 January 2010 22:23:18

0.

Cc:

resurfaced. to the reasons and schedule of the resurface as it is an almightly cophotographic evidence. Can you please provide information relating road got worse in the preceding 12 months. We can provide sliproad on a daily basis and we know with certainty that the of the road surface was not contributed to by the HGVs using the Worcestershire Council to conduct a site visit and then the road be incidence that we fight to get an inspection and plead with burger van. Many many local residents, including myself, use that the priviledge argument, residents will contest that the deterioration Thank you for the response however, whilst I understand

public purse and undermine your efforts to-date. that the continued use of the sliproad by HGVs will further drain the What is frustrating is that the Local Authority will not acknowledge

Regards

Subject: FOI 2838637 cost of road re-surface Date: Wed, 20 Jan 2010 12:53:54 +0000

surface. INFORMATION REQUEST CONCERNING cost of road re-**ENVIRONMENTAL INFORMATION REGULATIONS 2004-**



16/06/2010

Windows Live Hotmail Page 1 of 1

Mobile food van - Help please

Sent: To:

From:

CC:

about a mobile food van and the associated issues outlined below: County Council and Highways Dept at Bromsgrove District Council On behalf of the residents action group for Blind Lane and Broad Lane, can you please make representation to both Warwickshire

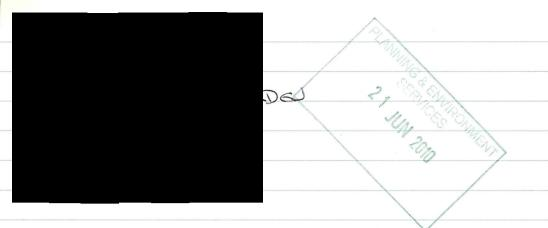
and the issue is complicated by the ownership between Warwickshire or satisfactory response. The food van is on the grassland belonging a number of incidents reported and we are unable to get any action County Council and Bromsgrove District Council. permanent lodging of a portaloo in the hedgerow. There have been complaint about the van being parked on the embankment and the and were given a service request number of 2052932. We lodged a road off the A435 (towards Redditch) on the approach to Broad Lane, Tanworth In Arden. We first reported the matter on 15th October The mobile food van is parked on the grass embankment on the slip

service such activity. us on that sliproad as there is a little unoccupied field that would Alderhanger Lane issue and if we are not careful, it will be back with desperate for your help. You fought tirelessly for us over the the sliproad has now turned into an overnight truck stop, we are to Bromsgrove). The portaloo is an absolute eyesore and given that It is wholly unacceptable that a food van is unregulated and just I believe this to be the same foodseller that was in Alderhanger Lane. pitches up at the side of the road (now on the grassland belonging

deckchairs selling flowers from the boot of the car. van and on a number of occasions, flowersellers have pitched up with the grassland. The owner has resorted to flags waving from the food portaloo and stop the food van (towed by a 4x4) from reversing onto We have asked that the Council enforce against the placing of the

highways. turnoff and another nailed to the tree by the scrapyard on the advertises on the A435: (one sign by the bridge after the Portway The seller has clearly been advised about advertising hoarding and opposite carriageway. We ask that these signs are removed by

inriediation Fron if there were normanent damage they would still obstruction and no permanently damage so there is no police matter. They keep saying it is a police matter but there is no We ask that the Council conduct a site visit and deal with this



DEAR SIR OR MADAM AS A RESIDENT OF BUND LANE MY HUSBARD AND MYSELF WHICH IS ONLY A SMALL PART OF THE COMMUNITY THE STRONGLY OJECT TO THIS LIDENCE BENG GIVEN. IT IS FIRST A DANGER TO ALL DRIVERS WHO USE THE SLIP ROAD TO COME OFF THE A435. LORRIES AND HGU VEHICLES ARE ALL OVER THE GRASS VERGES TYRE MARKS ARE ALL OVER THE GRASS. ONE DAY THERE WILL BE A BIG ACCIDENT. By THE TREES ON THE A 436 SIGNS ARE HUNG IN TREES TO TELL PEOPLE TO PULL IN. ALSO HOU WAGONS ARE PARKING THIER ALL WIGHT AND IT LOOKS SUCH AN EYE SORE.

ME PAY A LOT OF MONEY FOR OUR
HOMES AND WE ALL TRY TO KEEP.
TANWORTH A NICE PLACE TO HIVE BUT
WITH THE BURGER VAN AND THE CAR
BOOT SALE ON WEEK ENDS IT IS
NOISY TO SAY THE LEAST. ALSO
THEORE HAVE BEEK CAR'S PULLING ONTO
THE SIP ROAD FROM BROAD LANE
AND LOINING THE 435 FROM THERE
IF A CAR COMES OFF THERE WILL
BE A BIG CRASH. PLEASE CONSIDER
ALL THE OBJECTIONS BEFORE MAKING
A DECISION.

HERS



pnoto tacen

Fricting 28/5/10 @

19.23.

No tracker on site
but lowby utilised
for overnight parking
and to use the portation
Ponced over bank relicion

Google maps Address

AFFENDIX

To see all the details that are visible on the screen, use the "Print" link next to the map.

